


### Project Purpose

 The Golden Gate Bridge, Highway and Transportation District (District) proposes to restore four acres of its tidal marsh property in Corte Madera in order to fulfill outstanding obligations:



 In the 1990s, local environmental groups settled with the District on restoring 2 acres of marsh in response to high speed ferry use.



Restore tidal marsh habitat



Create salt marsh harvest mouse habitat



Create California Ridgway's rail habitat





### Property Location





**Photo: WRA** 



Aerial Imagery Source: Google Earth






#### Public Access Easement

- 1. The 1973 BCDC Permit associated with construction of Larkspur Ferry Terminal, and its subsequent amendments, required a 10-foot wide public access easement along the eastern and southern perimeter berms of the property.
- 2. The District transferred this 10-foot wide public access easement to the Town of Corte Madera by a Grant of Easements and Agreement dated October 1982.
- 3. The Town of Corte Madera's public access easement is a public access spur and is not part of the Bay Trail. It does not include central areas of property.
- 4. No public access easement exists along the northern perimeter berm of the property adjacent to the drainage channel (although the public informally uses this area).
- 5. Existing land uses of the property will resume following project completion, including informal public uses.






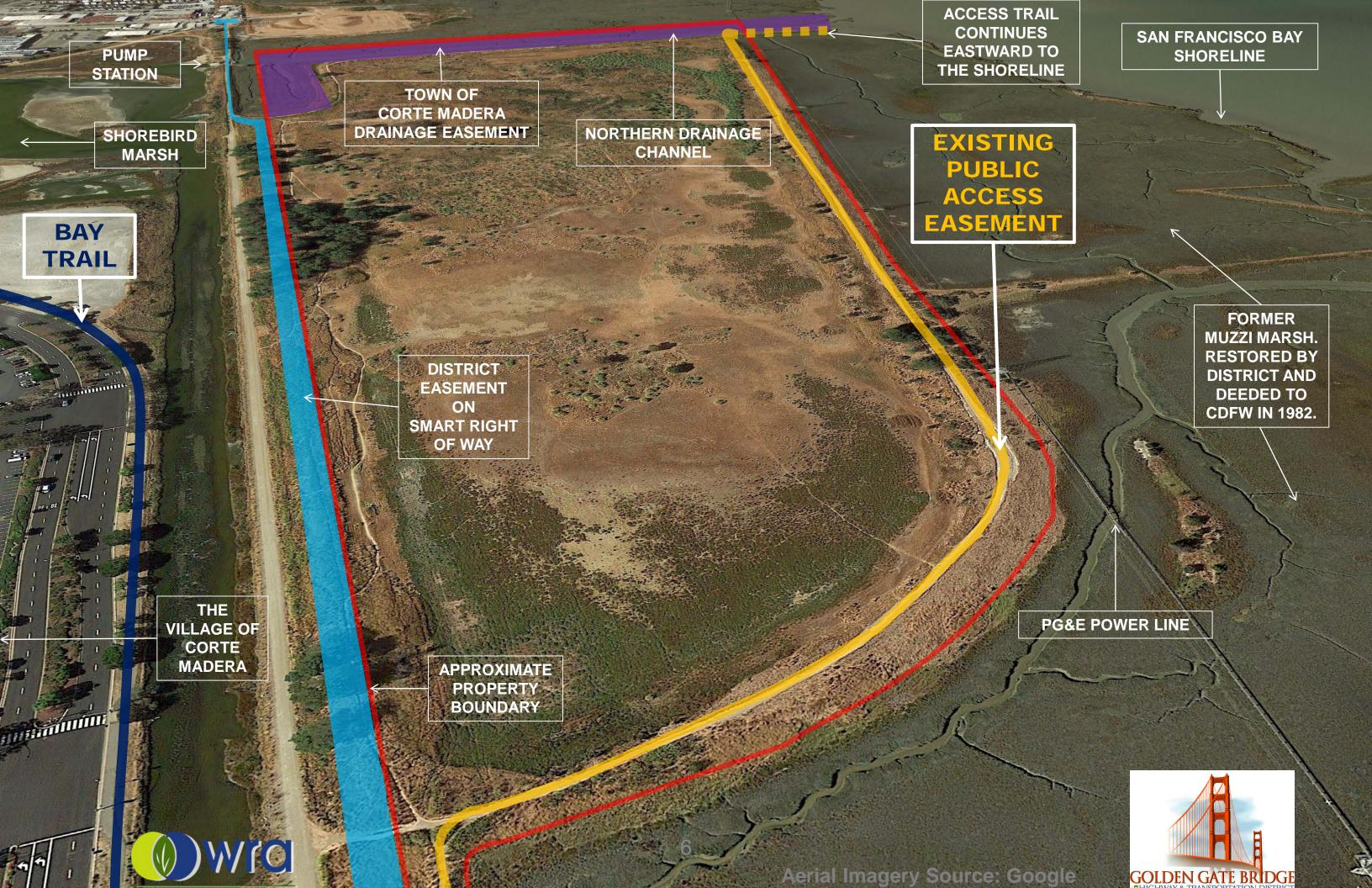




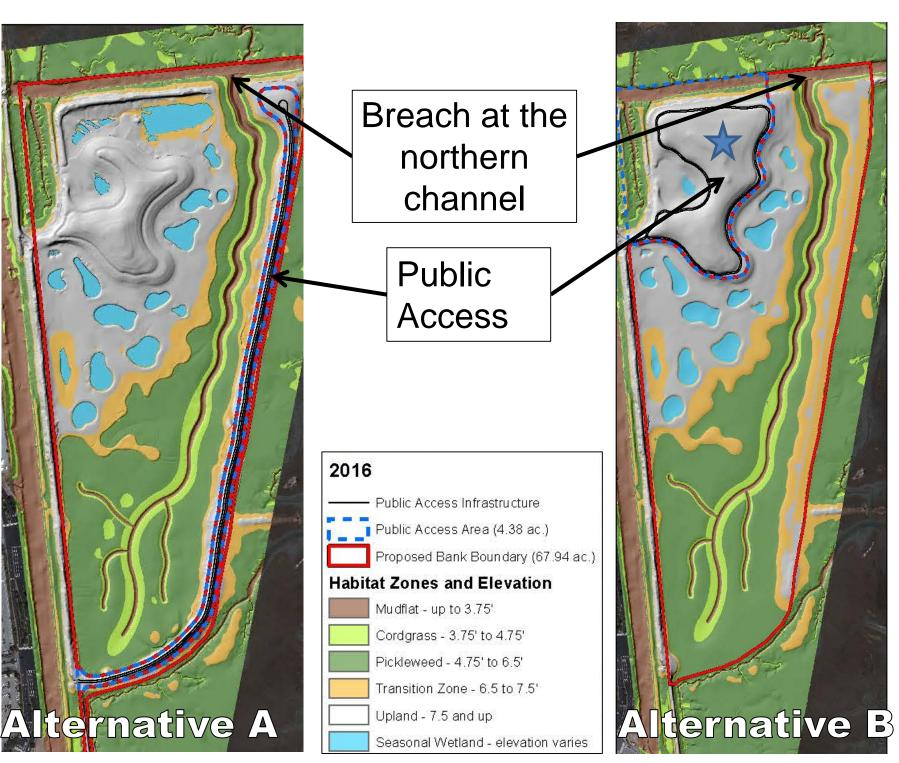








## March 21, 2017 Presentation of Concepts Alternatives A and B



#### **Both Alternatives:**

- Restore:
  - ~25 acres of tidal marsh
  - ~6 acres of seasonal wetlands
- Habitats resilient to sea level rise
- Opportunity for the restoration areas to be annexed into the Corte Madera Ecological Reserve





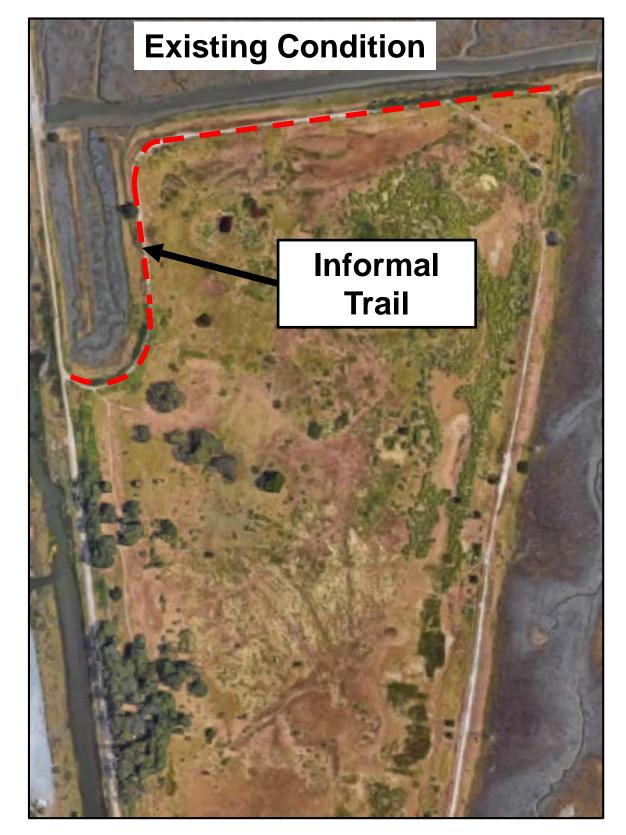
# Following the March 21, 2017 Presentation

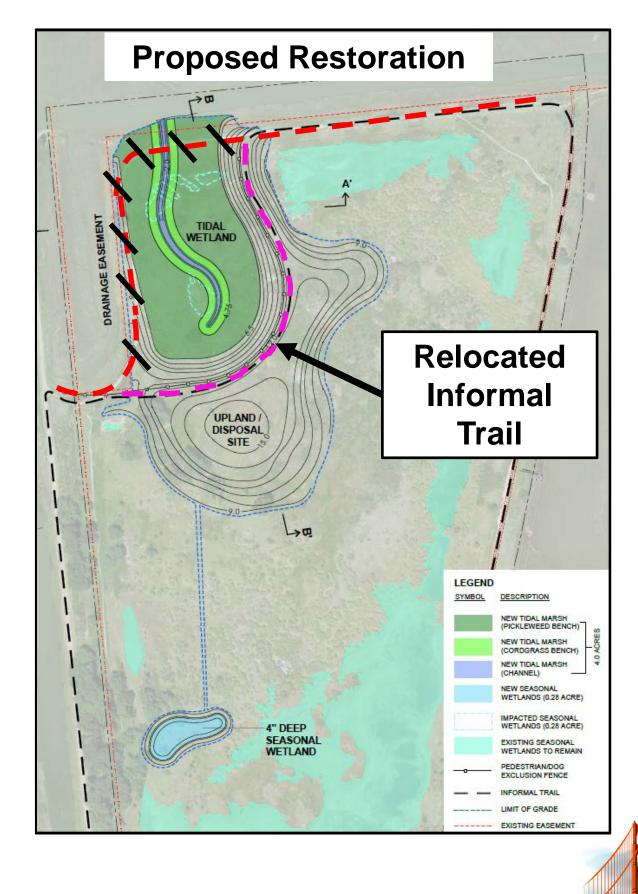
- District received public comments
  - Desire to maintain existing public access location and informal loop trail
- District met with regulatory agencies to discuss receiving credits for performing additional marsh restoration
- District determined that it should pursue a smaller project that would fulfill its mitigation obligations
- District reviewed potential locations for a 4-acre wetland restoration project on the parcel that would allow for maintaining an informal loop trail





#### **Proposed Project Location**

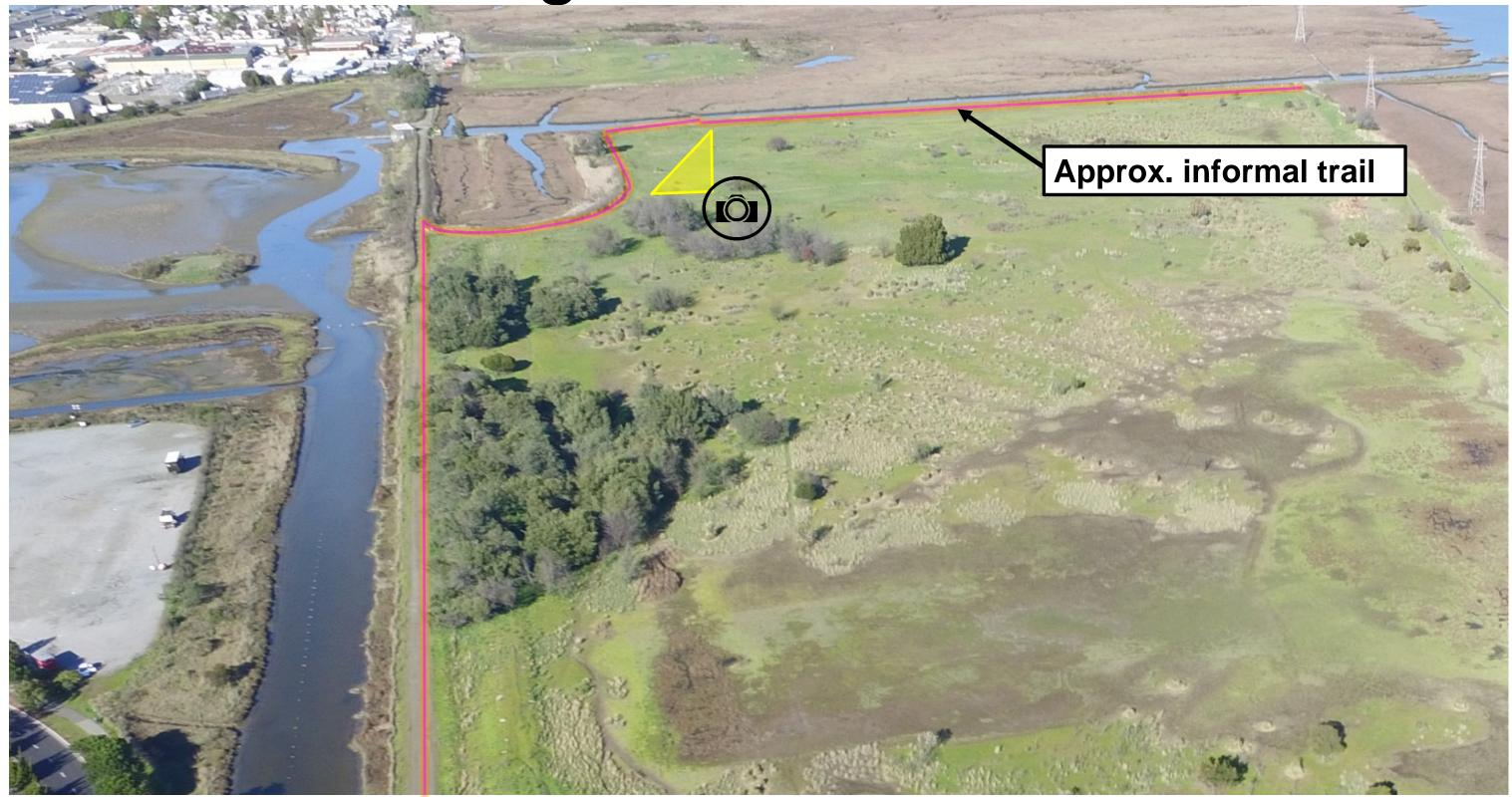




GOLDEN GATE BRIDGE HIGHWAY & TRANSPORTATION DISTRICT



## Existing Site Conditions







#### Existing Site Conditions (continued)

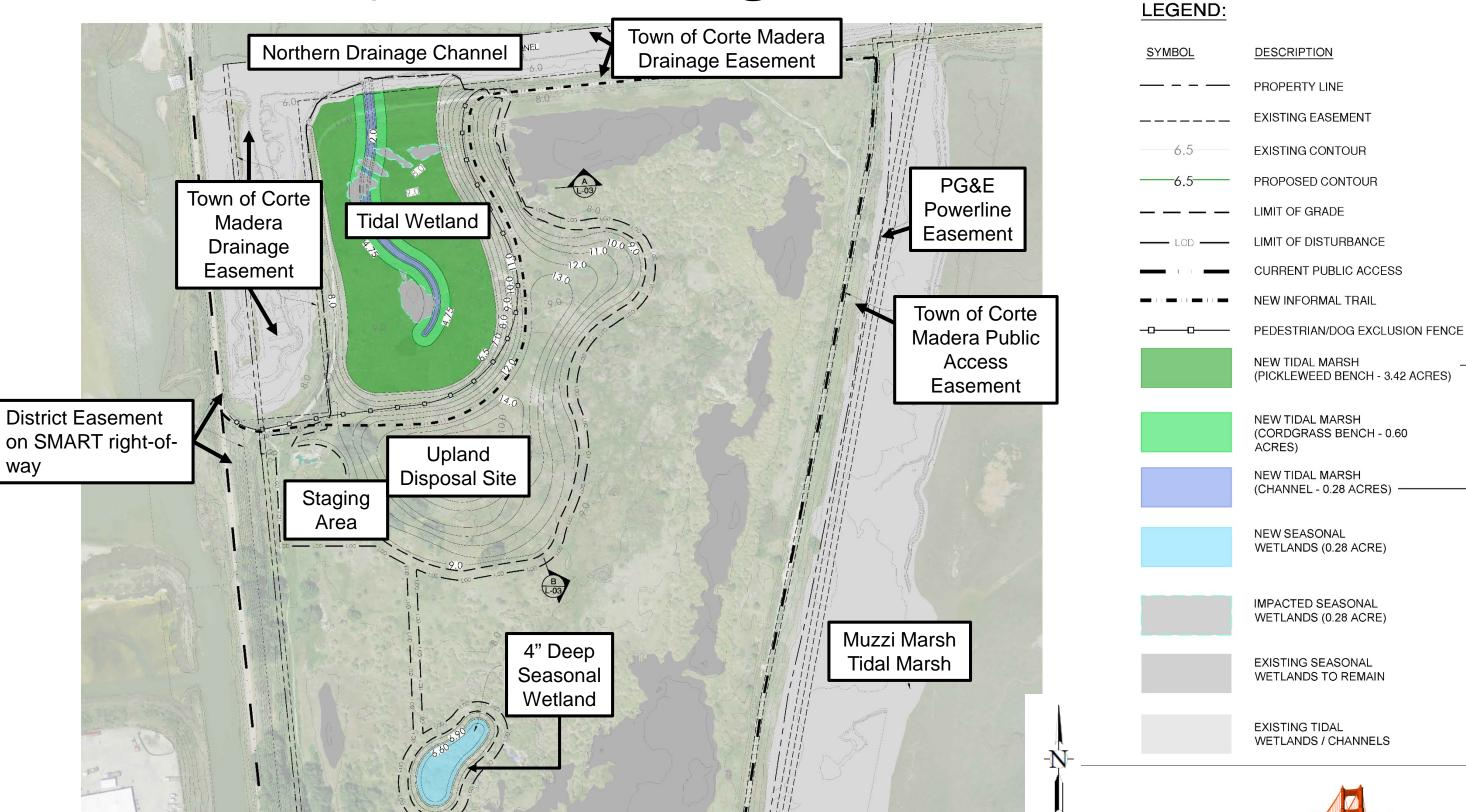




Looking Northwest – Aerial View



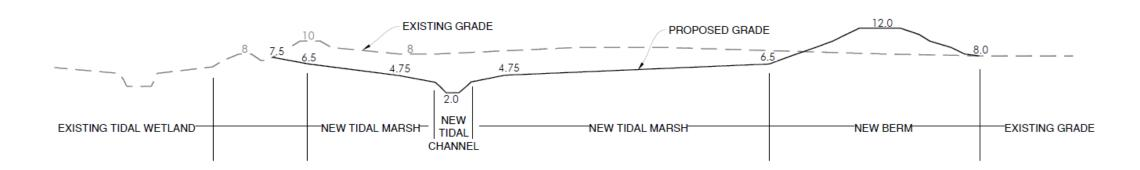
### Project Design Concept



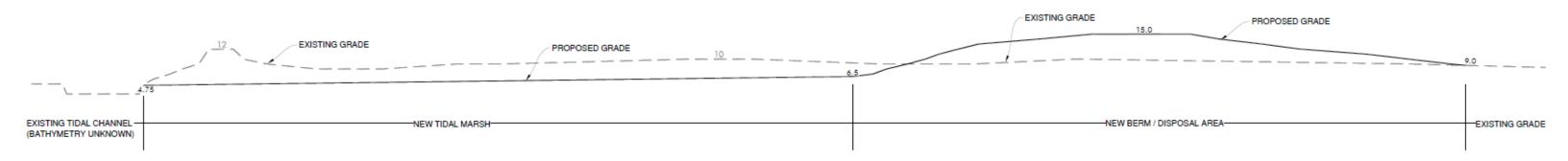


ENVIRONMENTAL CONSULTANTS

## Project Design Concept



#### SECTION A



#### SECTION B





#### Questions?

Additional questions and comments may be sent to:

Priya Clemens

Director of Public Affairs

pclemens@goldengate.org



